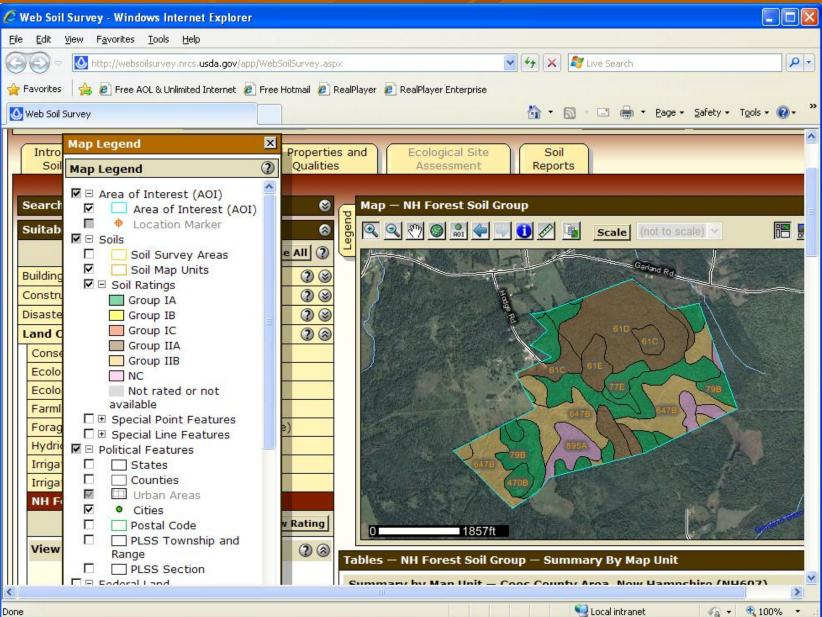
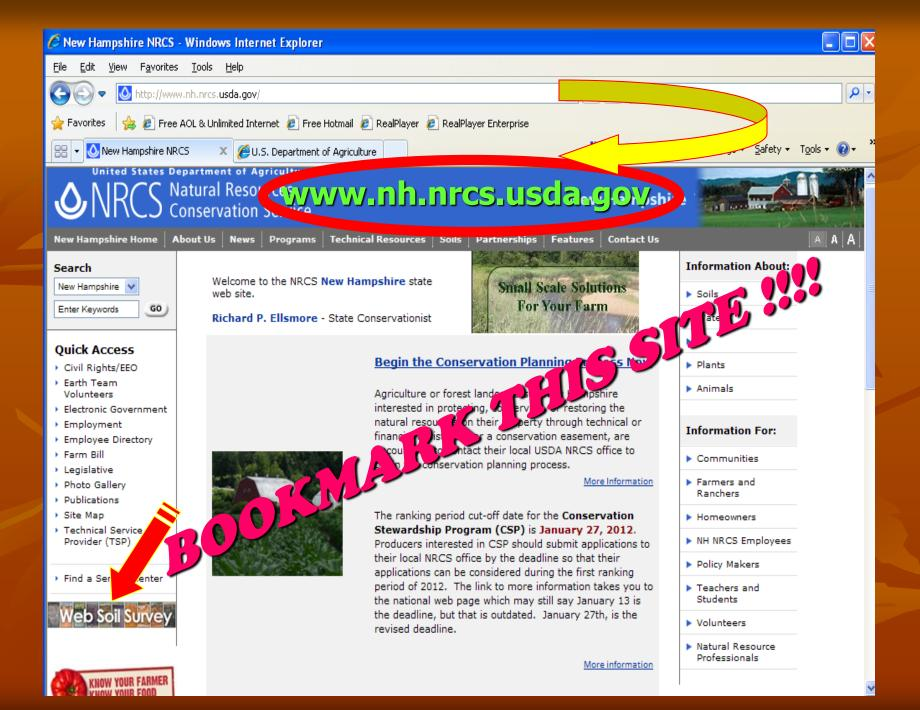
NH Important Forest Soil Groups Web Soil Survey Reports, Maps & Interpretations

Joe Homer January 25, 2012

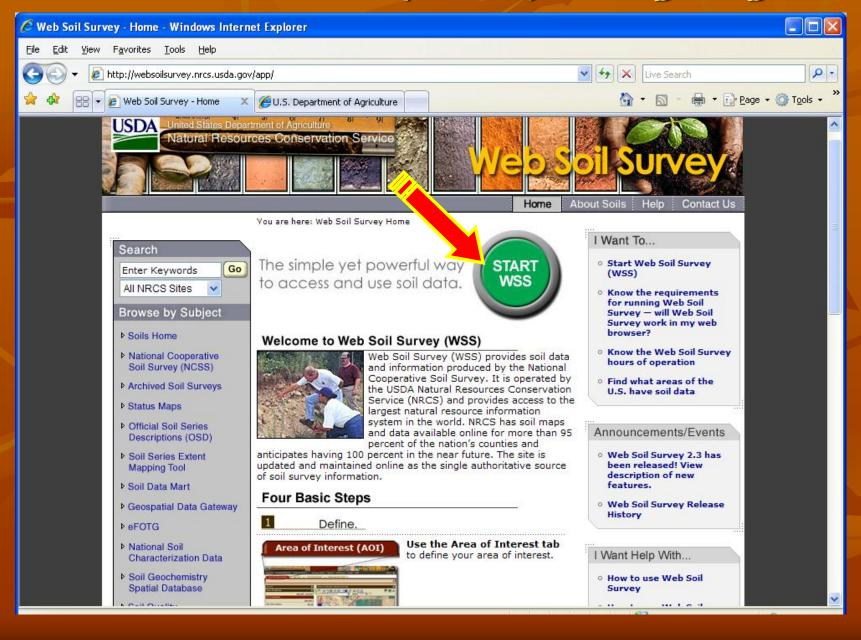
NRCS Natural Resources Conservation Service

NH Important Forest Soils <u>Now</u> on Web Soil Survey





Web Soil Survey – Opening Page





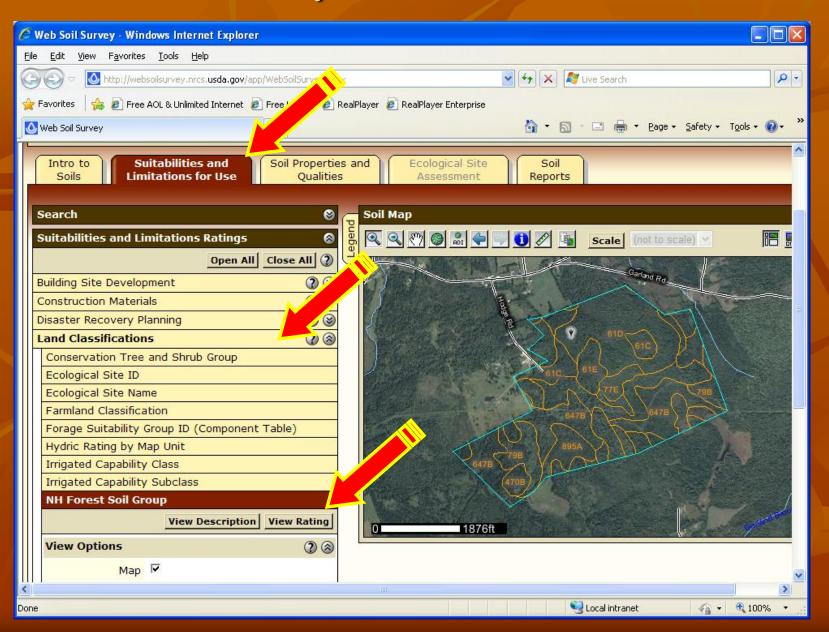
Create Your Area of Interest

🖉 Web Soil Survey - Windows Internet Explorer	
Eile Edit View Favorites Tools Help	
O + Matter Method Me	px 😽 🛠 Live Search 🖉 🗸
🚖 🍻 💽 Web Soil Survey	🟠 🔹 🔝 👘 🖶 Bage 🔹 🎲 Tools 🔹 🎽
USDA United States Department of Agriculture 71 8 91 Natural Resources Conservation Service	
Contact Us Download Soils Data Archived Soil Survey	s Soil Survey Status Glossary Preferences Logout Help _A
	opping (Free)
Search 😵	Area of Interest Interactive Map
Quick Navigation 🚳	
Navigate By 🛞	View Extent Contiguous U.S. Scale (not to scale)
Address	
State and County	O servicely Rd
View	
State New Hampshire 💙	
County Rockingham 🗸	
(optional)	
View	
Soil Survey Area	Rockingham
Latitude and Longitude	NH
PLSS (Section, Township, Range)	the state of the second st
Bureau of Land Management	
Department of Defense	
Forest Service	
<	III Salistranet (* 100% *

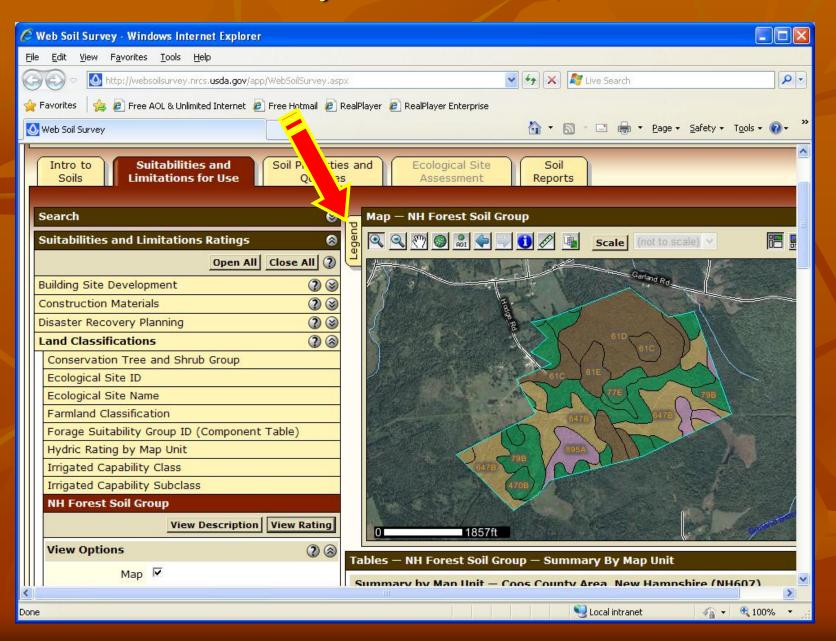
Soil Map on Aerial

🖉 Web Soil S	urvey - Windows Int	ernet Explo			
<u>Eile E</u> dit <u>V</u> ie	ew F <u>a</u> vorites <u>T</u> ools	Help			
00-[실 http://websoilsurvey.	nrcs.usda.gov,	app/WebSoilSurvey/	ey.aspx	•
🖌 🏟 🚺	Web Soil Survey			🔄 🔹 🔝 🔹 🖶 Page 🔹 🍈 Tools	• *
				Printable Version Add to Shopping Car	7.1
Search			0	Soil Map	
Map Unit Le	egend		0		
			0		
Rockingha	m County, New H	lampshire	(NH015) 🛞	anteid Rd	
Map Unit Symbol	Map Unit Name	Acres in AOI	Percent of AOI		
43C	Canton gravelly fine sandy loam, 8 to 15 percent slopes, very stony	9,6	23.4%	97 343G	
97	Greenwood and Ossipee soils, ponded	3.5	8.6%	140B 343G 495	The second
140B	Chatfield-Hollis- Canton complex, 3 to 8 percent slopes, very stony	5.5	13.4%		
343C	Canton gravelly fine sandy loam, 8 to 15 percent slopes, extremely bouldery	17.8	43.7%	0 606ft Warning: Soil Map may not be valid at this scale.	
447B	Scituate- Newfields	0.0	0.0%		
<					>
one				🔎 😔 Local intranet 🍭 100%	+

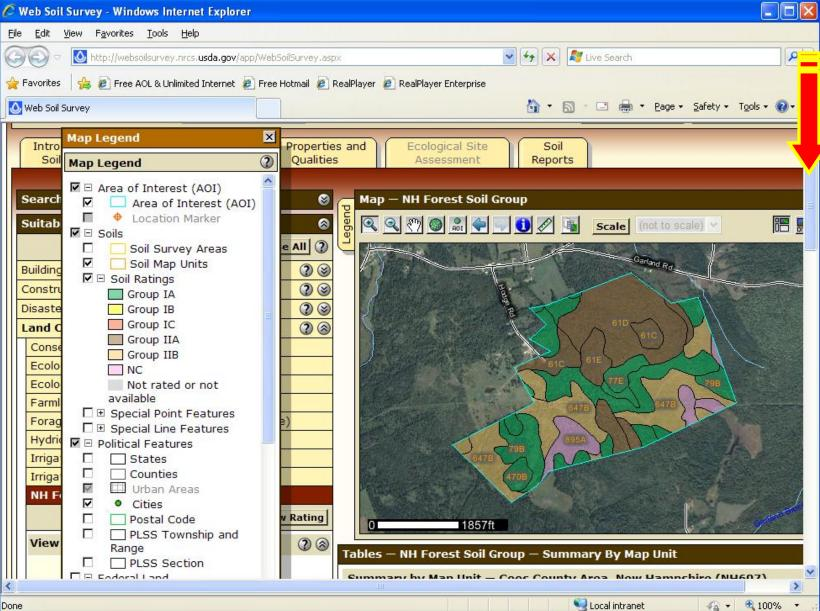
Create NH Important Forest Soils Map



Create NH Important Forest Soils Map



NH Important Forest Soils Map Legend



NH Important Forest Soils Map Data

🖉 Web Soil Survey - Windows Internet Explorer								
<u>File Edit View Favorites Iools H</u> elp								
🔄 🔄 🗸 🚺 http://websoilsurvey.nrcs. usda.gov /app/WebSoilSurvey.aspx								
🔆 Favorites 🛛 🚖 🕖 Free AOL & Unlimited Internet 🤌 Free Hotmail 🥔 RealPlayer 🤌 RealPlayer Enterprise								
Veb Soil Survey								
Tables – NH Forest Soil Group – Summary By Map Unit								
Image: PLSS Section Image: PLSS Section Imag								
D Bureau of Land Management	Map unit symbol	Map unit name	Rating	Acres in AOI	Percent of AOI			
Rating Options	61C	Tunbridge-Lyman-Rock outcrop complex, 8 to 15 percent slopes	Group IIA	29.0	7.4%			
Ivanced Options	61D	Tunbridge-Lyman-Rock outcrop complex, 15 to 25 percent slopes	Group IIA	89.7	23.0%			
View Description View Rating	61E	Tunbridge-Lyman-Rock outcrop complex, 25 to 35 percent slopes	Group IIA	13.9	3.5%			
onirrigated Capability Subclass oil Taxonomy Classification d Management ② ③	76C	Marlow gravelly fine sandy loam, 8 to 15 percent slopes	Group IA	0.5	0.1%			
ary Operations 2 3 3 reational Development 2 3 3 itary Facilities 2 3	77C	Marlow gravelly fine sandy loam, 8 to 15 percent slopes, very stony	Group IA	3.8	1.0%			
etative Productivity 2 3 ter Management 2 3	77E	Marlow gravelly fine sandy loam, 25 to 35 percent slopes, very stony	Group IA	9.3	2.4%			
	78B	Peru fine sandy loam, 3 to 8 percent slopes	Group IA	2.4	0.6%			
	79B	Peru fine sandy loam, 3 to 8 percent slopes,	Group IA	36.3	9.3%			
Done			Second Second	intranat	A + A +			

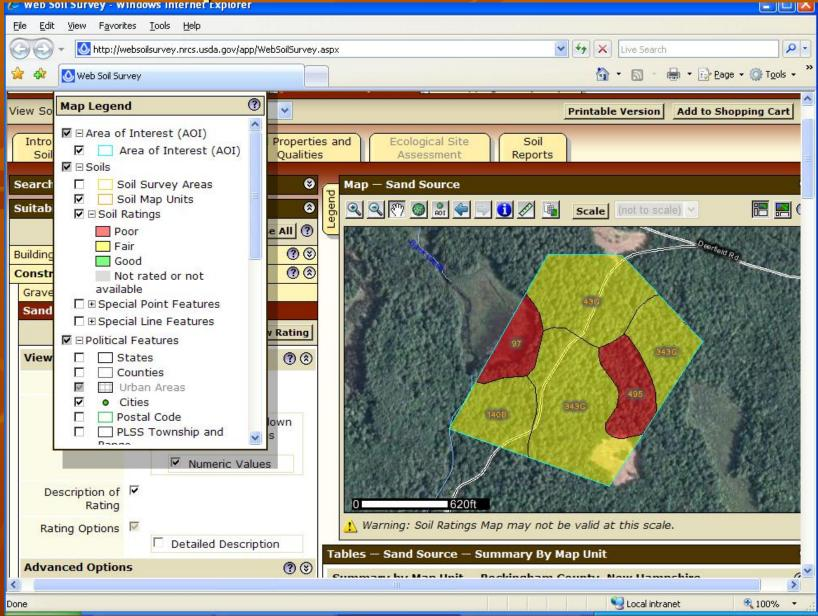
NH Important Forest Soils Definitions

🤗 Web Soil Survey - Windows Internet Explorer							
<u>File E</u> dit <u>V</u> iew F <u>a</u> vorites <u>T</u> ools <u>H</u> elp							
🔄 🔄 🗢 🚺 http://websoilsurvey.nrcs. usda.gov /app/WebSoilSurvey.aspx						P -	
🖕 Favorites 🛛 👍 🙋 Free AOL & Unlimited Internet 🙋 Free Hot	mail 🦻 RealPlayer 🧧	RealPlayer Enterprise					
Web Soil Survey			۰ 🟠	N - I	🖶 🔹 <u>P</u> age 🔹	<u>S</u> afety + T <u>o</u> ols + (∂ • "
	995A	Wonsqueak muck, 0 to 2 percent slopes	NC		1.7	0.4	%
	Totals for Area	of Interest			390.8	100.09	%
	Description —	NH Forest Soil Group					0
	for commercial f and managemen saturated hydra The grouping ap The NHFSGs hav evaluate the rel succession and soils are assigne New Hampshire forest products map units are vo species generall to county. This IA—This group of soils. Generally,	Sroups (NHFSGs) consist forest products, their su nt. Considered in groupin aulic conductivity, availa oplies only to soils in the ve been developed to he lative productivity of soi how soil and site interace ed to one of five groups either vary so greatly of that they have not bee ery poorly drained soils a ly growing in climax stan information is available consists of very deep, lo these soils are more fer	itability og the r ble wa State State elp land is and ctions i (IA, IB r have n assig and soi ids in e through pamy, n	v for nativ map units ter capac of New H d users an to better nfluence , IC, IIA, such a lin ned to ar ls at high ach of th h local NR	ve tree growth are depth to ity, drainage lampshire. Ind managers in understand p management and IIB). Sev nited potentia n NHFSG (NC) elevations. T e five NHFSG CS field office y well drained	n, and their use bedrock, texture class, and slope n New Hampshire atterns of plant decisions. The eral map units ir l for commercial . Examples of NC he kinds of tree s vary from countes. or well drained	e,
	IB—The soils in slightly less fert drained. Their so as abundant as	oisture relationships. this group are generally ile than group IA soils. O oil moisture is adequate that in group IA soils. this group are in areas o	for goo	B soils are od tree gr	e moderately v owth, but it r	well drained or w nay not be quite	
Cone				💟 Locali		▼ ● 100%	

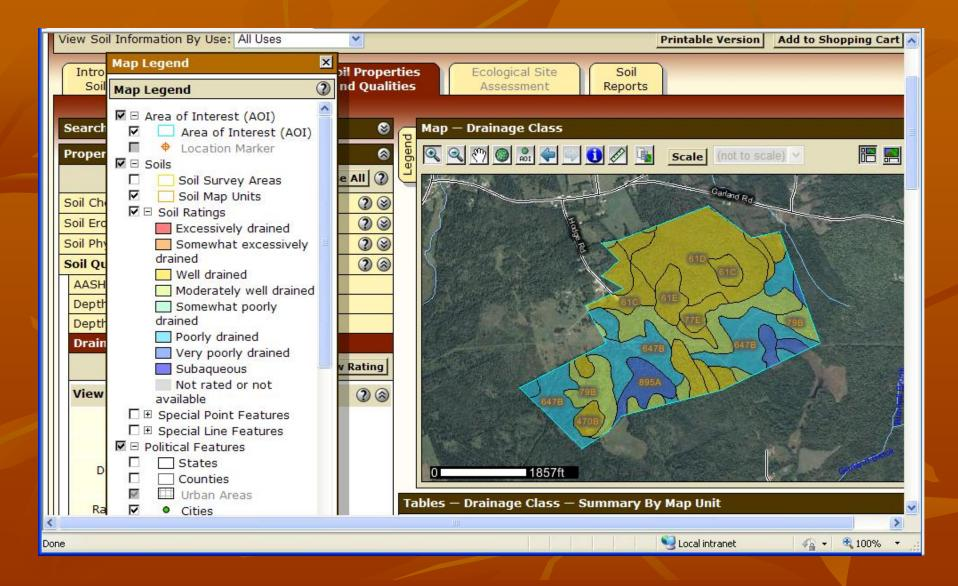
Hydric Soils Map

(🗢 web Soll Survey - windows internet Explorer File Edit View Favorites Tools Help ✓ +₂ × PT http://websoilsurvey.nrcs.usda.gov/app/WebSoilSurvey.aspx Live Search (\Rightarrow) 🟠 🔹 🔝 🕤 📥 🔹 🔂 Page 🔹 🙆 Tools 🔹 Web Soil Survey Map Legend × Soil Data Explorer Shopping Cart (Free) Area ? Map Legend View So ¥ Printable Version Add to Shopping Cart ~ Area of Interest (AOI) Intro Properties and Ecological Site Soil $\mathbf{\nabla}$ Area of Interest (AOI) **Oualities** Assessment Soil Reports ▼ E Soils Soil Survey Areas Map — Hydric Rating by Map Unit Search ۲ Legend 2 Soil Map Units 0 2 2 Suitab UR. Scale (not to scale) ~ e All 🕐 All Hydric Partially Hydric 3 3 Building Not Hydric ? 3 Constru Unknown Hydric 3 3 Not rated or not Disaste available ? 3 Land C □ Special Point Features Conse □ Special Line Features Ecolo Political Features Ecolo States Farml Counties П V. Urban Areas Forad 2 Cities Hydr Postal Code v Rating ? 3 **View Options** Map 🔽 0 620ft Table V Warning: Soil Ratings Map may not be valid at this scale. Description of Datina > 幌 Local intranet 💐 100% 🔹 Done

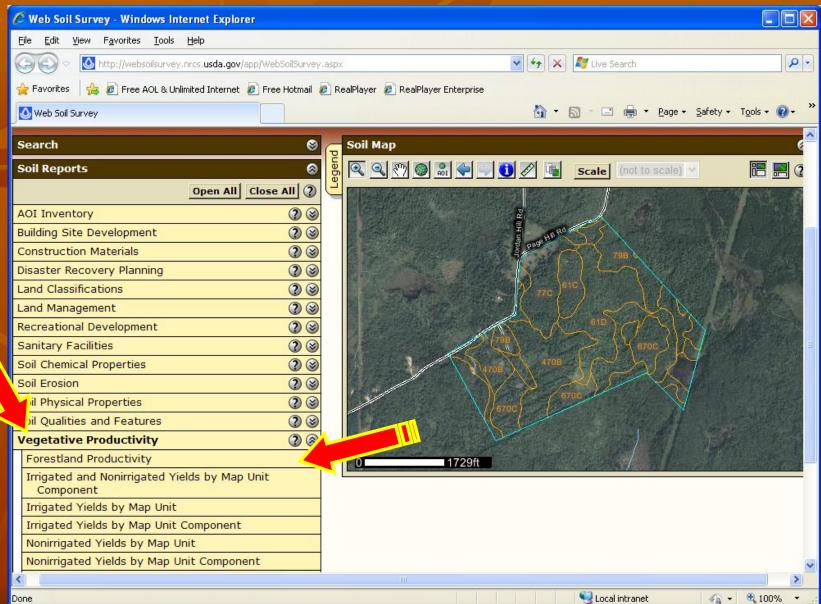
Map for Source of Sand



Drainage Class Map



C Web Soil Survey - Windows Internet Explorer	
Eile Edit ⊻iew Favorites Tools Help	
COC V Mebsoilsurvey.nrcs.usda.gov/app/WebSoilSurvey.asp	🗴 💽 🐓 🗶 🌌 Live Search 🖉 🖓
🖕 Favorites 🛛 👍 🙋 Free AOL & Unlimited Internet 🙋 Free Hotmail 🙋 F	RealPlayer 🙋 RealPlayer Enterprise
Web Soil Survey	🏠 🔻 🔂 - 🖂 🚔 - Bacht - Safety - Tools - 🔞 - 🎽
	ta Explorer Shopping Cart (Free)
View Soil Information By Use: All Uses	Print by on Add to Shopping Cart (
New Soli Information by Ose. An Oses	TTIL AUGUSTOPPING COTE (
Intro to Soils Limitations for Use Qualities	
Soils Limitations for Use Qualities	Assessment Reports
Search 😵 🦲	Soil Map 6
Soil Reports	🔍 🔍 🖤 🎯 🔊 🗣 🚽 🚺 🖉 🖷 Scale (not to scale) 🗹 🛅 🔗 📿
Open All Close All 👔	
AOI Inventory	
Building Site Development (2) (3)	TONY HU RO
Construction Materials	2 Page 798
Disaster Recovery Planning 🛛 🔇	
Land Classifications	77C) ^{91C}
Land Management 🛛 🔇 🎯	
Recreational Development 🛛 🖉 🎯	
Sanitary Facilities 🛛 🔇 🎯	(TOB) Coroc (N
Soil Chemical Properties 🛛 🖉 🎯	4708
Soil Erosion 🛛 🔇 🎯	
Soil Physical Properties 🛛 🕡 🛞	aroc aroc
Soil Qualities and Features	
Vegetative Productivity	
Waste Management 🛛 🔇 🎯	0 1729ft
Water Eastures	
Done	🔍 Local intrapet 🦨 🔹 😤 100% 🔹



🖉 Web Soil Survey - Windows Internet Explorer	
File Edit View Favorites Tools Help	
C	Aspx 💽 🐓 🗶 灯 Live Search
🖕 Favorites 🛛 🚖 🔊 Free AOL & Unlimited Internet 🖉 Free Hotmail	🔊 RealPlayer 🙋 RealPlayer Enterprise
Web Soil Survey	🐴 🔻 🔝 👘 🖾 💼 👻 Page 👻 Safety 👻 Tools 👻 🔞 👻
Search 🛛 😒	Soil Map 🥵
Soil Reports 🔗	Cale (not to scale) V III P 2
Open All Close All 🔇	
AOI Inventory	
Building Site Development 🛛 🔇 🎯	
Construction Materials	798
Disaster Recovery Planning 🛛 🔇 🎯	
Land Classifications	V TTC OIC
Land Management 🛛 🔇 🎯	
Recreational Development 🛛 🔇 🎯	610
Sanitary Facilities 🛛 🔇 🎯	(TOB) CTOC
Soil Chemical Properties 🛛 🔇 🎯	470B 470B
Soil Erosion 🕜 🎯	
Soil Physical Properties 🛛 🔇 🎯	aroc 6700
Soil Qualities and Features 🛛 🔇 🎯	
Vegetative Productivity 🛛 🔇 🛞	
Forestland Productivity	1729ft
View Description View Soil Report	
Options (2) 🛞	
Include Minor Soils	
View Description View Soil Report	~
<	
Done	Scal intranet 🎣 🔹 🔍 100% 🔹 🕫

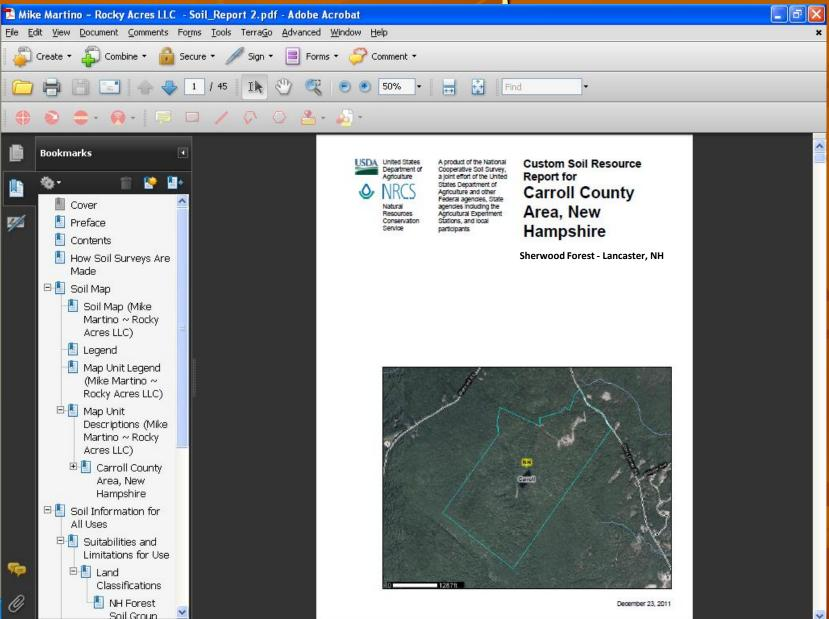
Web Soil Survey - Windows Internet Explorer				
e <u>E</u> dit <u>V</u> iew F <u>a</u> vorites <u>T</u> ools <u>H</u> elp				
A the solution of the solut	🗸 😽 🗙 🧖	Live Search		
Favorites 🛛 🚖 🖉 Free AOL & Unlimited Internet 🥏 Free Hotmail 😰 RealPlayer 🤌 RealPlayer Enterprise				
	A . 0		• Dogo - S	afety + T <u>o</u> ols + 🧃
Web Soil Survey		- 🗆 🖶	• Eage • 2	
AOI Inventory	Hu			
Building Site Development 🕜 🎯	Po HI Rd	5		
Construction Materials (2) (2)		798		
Disaster Recovery Planning 🛛 🕥 🎯	S lete(这 代。」这個語
Land Classifications	(77° {)	A	(1979
Land Management 🛛 🖓 🎯	AK	ID M		et puisting to
Recreational Development 🕜 🎯		> \\ 670	JNN.	
Sanitary Facilities	4708	\sim h	$\mathcal{O}\mathcal{H}$	
Coil Chemical Preparties	$\langle \rangle $		A A A A A A A A A A A A A A A A A A A	
	y pro-	12	$\langle \gamma \rangle$	
Soil Erosion	C (670C	2	$\overline{\mathbb{A}}$	
Soil Erosion ② ③ Soil Physical Properties ② ③	C 670C		$\overline{\mathbf{A}}$	
Soil Erosion Image: Constraint of the second seco	o (0700			
Soil Erosion ② ③ Soil Physical Properties ② ③	o ((070C			
Soil Erosion Soil Erosion Image: Constraint of the second se	e eroc			
Soil Erosion Image: Constraint of the second se	tivity			<u> </u>
Soil Erosion Soil Erosion Image: Constraint of the section of th				 8 8
Soil Erosion Image: Constraint of the sector of the se	npshire	ial product		Trees to
Soil Erosion Image: Constraint of the second se	mpshire e Potent Common	Site	Volume	8
Soil Erosion Include Minor Soil Erosion Include Minor Soil Physical Properties Include Minor Soil Qualities and Features Include Minor Soils Include Minor	npshire e Potent			Trees to
Soil Erosion Image: Constraint of the second se	mpshire e Potent Common	Site	Volume of wood	Trees to
Soil Erosion Soil Physical Properties Soil Qualities and Features Soil Qualities and Features Soil Qualities and Features Soil Productivity Forestland Productivity View Description View Description View Description Soils View Description	mpshire e Potent Common	Site	Volume of wood fiber	Trees to
Soil Erosion Soil Physical Properties Soil Qualities and Features Soil Productivity Forestland Productivity View Description View De	mpshire e Potent Common	Site	Volume of wood fiber	Trees to
Soil Erosion Image: Constraint of the second se	mpshire e Potent Common	Site	Volume of wood fiber Cu ft/ac	Trees to

🧭 Web Soil Survey - Windows Internet Explorer						
<u>File E</u> dit <u>V</u> iew F <u>a</u> vorites <u>T</u> ools <u>H</u> elp						
🕞 🕞 🗢 🚺 http://websoilsurvey.nrcs. usda.gov /app/WebSoilSurvey.asp:	x	- f+ 🗙 ಶ	Live Search		P	
🖕 Favorites 🛛 🚖 💋 Free AOL & Unlimited Internet 🖉 Free Hotmail 🖉 RealPlayer 🖉 RealPlayer Enterprise						
💽 Web Soil Survey						
		<u> </u>	4 <u>m</u> p	E.		
Forestland Productivity	Report — Forestland Production	vity			8	
View Description View Soil Report	Casa Caunta Anan Nam Uran					
Options (2) 🛞	Coos County Area, New Ham				8	
Include Minor	Map unit symbol and soil name	Common	ial product Site	Volume	Trees to manage	
Soils		trees	Index	of wood fiber		
View Description View Soil Report				Cu ft/ac		
Irrigated and Nonirrigated Yields by Map Unit Component	61C—Tunbridge-Lyman-Rock			60 10/00		
Irrigated Yields by Map Unit	outcrop complex, 8 to 15					
Irrigated Yields by Map Unit Component	percent slopes			-		
Nonirrigated Yields by Map Unit	Tunbridge	Balsam fir	_		Balsam fir, Eastern	
Nonirrigated Yields by Map Unit Component		Eastern white pine	50	86	white pine,	
Rangeland and Forest Vegetation Classification, Productivity, and Plant Composition		Northern	_	0	Red spruce, Scotch pine,	
Rangeland Productivity		red oak			Tamarack, White spruce	
Rangeland Productivity and Plant Composition		Paper birch	-	0	white sprace	
Windbreaks and Environmental Plantings		Red spruce	50	114		
Waste Management (2) (2)		Sugar	60	43		
Water Features (2) (2)		maple		42		
Water Management 2 3		White ash	65	43		
		White spruce	55	129		
		Yellow birch	55	29		
	Lyman	Balsam fir	60	114	Balsam fir,	
lone			Local intrane		🖓 🔹 🔍 100% 🔹	


Get Your Customized Report!

🖉 Web Soil Survey - Windows Internet Explorer	
Eile Edit View Favorites Tools Help	
COC V Mebsoilsurvey.nrcs.usda.gov/app/WebSoilSurvey.aspx	🖌 😽 🔀 Live Search
🖕 Favorites 🛛 👍 🙋 Free AOL & Unlimited Internet 🙋 Free Hotmail 🙋 Real	Player 🖉 RealPlayer Entergine
Web Soil Survey	🐴 • 🔊 - 🖃 🛻 • Page 🚺 fety • Tools • 🕢 • *
Contact Us Download Soils Data Archived Soil Surveys	Soil Su
Area of Interest (AOI) Soil Map Soil Data Explorer Shoppi Cart (Fr	
View Soil Information By Use: All Uses	Printable Version Add to Shopping Cart
Intro to Soils Suitabilities and Limitations for Use and Qualities	
Search 😵 🦲	Map — Drainage Class
Properties and Qualities Ratings	🔍 🔍 🖤 🎯 🔝 <table-cell-rows> 🗐 🚺 🖉 🍓 Scale (not to scale) 🗙 🛅 📰</table-cell-rows>
Open All Close All 👔	
Soil Chemical Properties	Garland Rd
Soil Erosion Factors	
Soil Physical Properties	
Soil Qualities and Features (2) 🛞	Care Date
AASHTO Group Classification (Surface)	
Depth to a Selected Soil Restrictive Layer	
Depth to Any Soil Restrictive Layer	
Drainage Class	6476
View Description View Rating	
View Options	79B 895A
Map 🔽	(1708)
S Done	▶ ♦ ♦ 100% •

Custom Report



This Web Soil Survey Stuff Is GREAT!



For More Information Contact: John Lanier Wildlife Management Institute



For More Information Contact:

Joe Homer Assistant State Soil Scientist joseph.homer@nh.usda.gov 603-788-3818 ext 101

www.nh.nrcs.usda.gov





The U.S. Department of Agriculture (USDA) prohibits discrimination in all its programs and activities on the basis of race, color, national origin, age, disability, and where applicable, sex, marital status, familial status, parental status, religion, sexual orientation, genetic information, political beliefs, reprisal, or because all or part of an individual's income is derived from any public assistance program. (Not all prohibited bases apply to all programs.) Persons with disabilities who require alternative means for communication of program information (Braille, large print, audiotape, etc.) should contact USDA's TARGET Center at (202) 720-2600 (voice and TDD). To file a complaint of discrimination, write to USDA, Director, Office of Civil Rights, 1400 Independence Avenue, S.W., Washington, D.C. 20250-9410, or call (800)795-3272 (voice) or (202) 720-6382 (TDD).

USDA is an equal opportunity provider and employer.